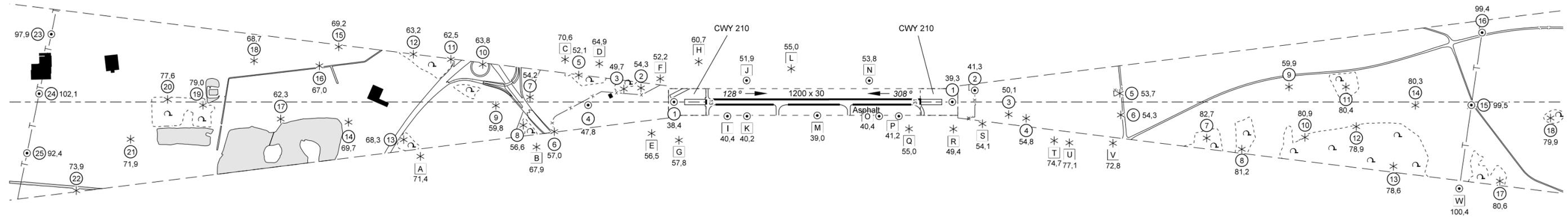
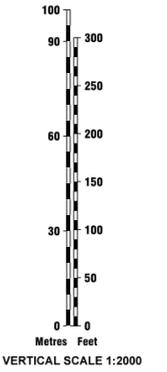
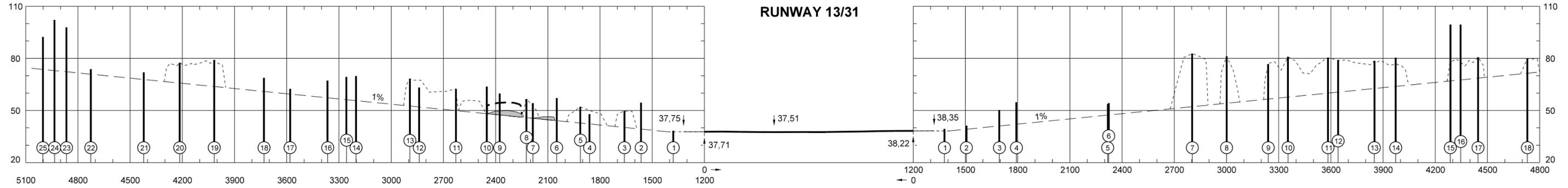


ENTFERNUNGEN UND HÖHEN IN METERN
DIMENSIONS AND ELEVATIONS IN METRES

DIMENSIONS AND ELEVATIONS IN METRES
MAGNETIC VARIATION 0.6° E (2012.07)




AMENDMENT RECORD		
NO.	DATE	ENTERED BY

Date of survey: 08/2011

RWY 13	DECLARED DISTANCES	RWY 31
1200	Take-off run available	1200
1410	Take-off distance available	1410
1200	Accelerate stop distance available	1200
1200	Landing distance available	1200

LEGEND

- Terrain penetrating obstacle plane
- Wooded areas penetrating obstacle plane
- Structure gauge
- Pole, tower, chimney, antenna
- Tree, shrub
- Building
- Obstacle penetrating obstacle plane, profile presentation
- Obstacle penetrating the transitional surfaces
- High tension cable, overhead cable
- Fence
- Railroad (one or more tracks)



Correction: New Survey.